

Ohio River Sub-Area Planning Louisville Segment

(how to get started)

Rick Jardine EPA R4OSC



"If your presence doesn't make an impact, your absence won't make a difference"



40 CFR 300.210 (c)

- Area Contingency Plans
 - (1) guides team member identification
 - (2) provides for overlap with Title III local planning districts
 - (3) specifies topics that shall be covered
 - (4) specifies the inclusion of a Fish and Wildlife and Sensitive Environments Annex



Team Identification 40CFR 300.210 (c)(1)

- RRTs, USCG DRGs, NSFCC,SSCs, SERCs, LEPCs (e.g. Louisville)
- EPA R4&5
- USCG D8, Sector Louisville
- Kentucky, Indiana
- DOI, USACE, USFS, DOE, NOAA, USNavy
- Tribal Members
- ORSANCO, Industry (e.g. Marathon)



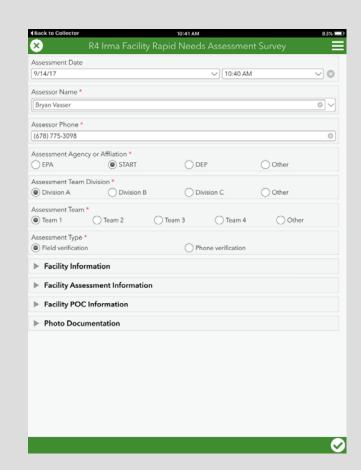
Topic Criteria 40CFR 300.210 (c)(3)

- (i) Description of the area
- (ii) Description of responsibilities to respond
- (iii) List of equipment and personnel available to respond
- (iv) Procedure for obtaining an expedited decision for dispersant use
- (v) Description of how the plan integrates with other pertinent plans



Going Digital

- Field Mobility
 - Collect and access data in the field
 - Form-based:
 Survey123 for ArcGIS
 - Map-based:Collector for ArcGIS





Going Digital Cont.

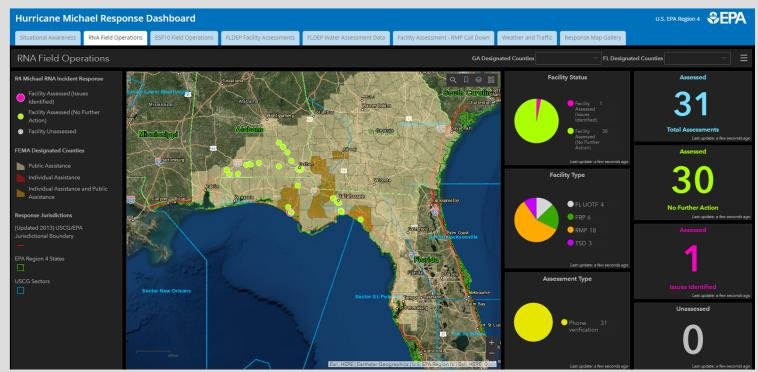
- Sharing and Collaboration
 - EPA GeoPlatform allows for sharing of content w/ project stakeholders
 - Constituent engagement





Going Digital Cont.

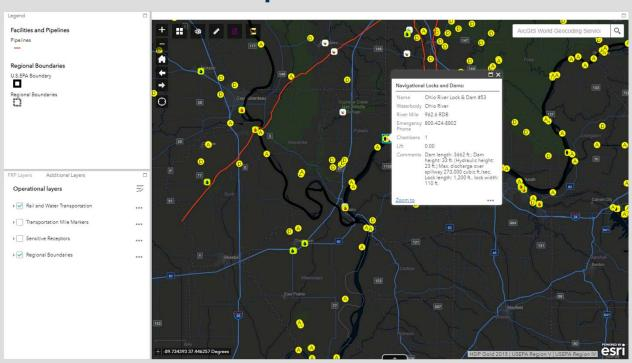
- Mapping and Visualization
 - Dashboards provide situational awareness and enable information-driven decision making





Looking Forward

 Implementation of digital workflows from the field to the map





Planning with Specifics

